




The Godrej story began in 1897, with the manufacturing of locks. Since then, we have set several benchmarks. From a state-of-the-art manufacturing facility in a suburb of Mumbai, we've reached homes, offices, industries and the hearts of millions of people in India and around the world. With a proud tradition of many firsts, we find ourselves at work every day, building on the foundation of trust that was laid 124 years ago.




A LEGACY BUILT ON TRUST

In 1943, Pirojsha Godrej laid the foundation for the sprawling industrial garden township now called Pirojshanagar in the suburbs of Mumbai, where the Godrej Group has its headquarters. Since the establishment of The Soonabai Pirojsha Godrej Foundation in 1943, Godrej has owned and cared for the largest privately managed belt of mangroves in Mumbai. Godrej's conservation efforts include on-site protection of the mangrove ecosystem, regular plantation programmes and management of a mangrove nursery. Over the next 50 years, we see Vikhroli transforming into a green industrial township that cares for its people and environment.







OUR SUCCESS OVER THE YEARS

In recent years, Godrej Properties has received over 250 awards and recognitions.

Builder Of The Year

CNBC - Awaaz Real Estate Awards 2019

Real Estate
Company Of The Year

8th Annual Construction Week India Awards 2018

Builder Of The Year

CNBC - Awaaz Real Estate Awards 2018

Brand Trust Report

The Most Trusted Real Estate Brand In The 2019



Best Real Estate Brand 2018

The Economic Times

India's Top Builders 2018'

Construction World Architect and Builder (CWAB) Awards 2018

The Golden Peacock
National Quality Award 2017

Institute Of Directors
27th World Congress On Business
Excellence And Innovation



CHANDIVALI-POWAI ITS A GOOD PLACE TO BE Welcome to Chandivali-Powai. A scenic place resting in the heart of a bustling city. While being close to all the comforts of a city, yet surrounded by hills and greenery, Chandivali-Powai has scaled as a preferred residential hub for many. Infact, it's one of Mumbai's best kept secrets when it comes to connectivity, convenience and quality of life, Chandivali-Powai ticks all the boxes in favour of a balanced lifestyle. Surrounded by scenic views and ample greenery, it's the perfect place to live an unruffled and blissful life in an address that's at the heart of all that's good. And what's more, Chandivali enjoys great connectivity to different parts of the city and very soon it will get even better. Stock image for representation purposes only

TOP-NOTCH SOCIAL INFRASTRUCTURE.



SCHOOLS & COLLEGES

 EuroKids Preschool, Powai 	2.0 kms	6 mins*
 Hiranandani Foundation School 	2.1 kms	7 mins*
 Bombay Scottish High School 	2.0 kms	7 mins*
 IIT Mumbai (Powai) 	3.7 kms	7 mins*
 ICFAI Business School 	3.1 kms	10 mins*
 Poddar International School 	3.4 kms	11 mins*



BUSINESS PARKS

•	Kanakia Bommerang, Chandivali	1.7 kms	5 mins*
•	Hiranandani Business Park, Powai	2.7 kms	9 mins*
•	Times Square, Marol	3.9 kms	9 mins*
•	SEEPZ, Andheri East	4.8 kms	12 mins*
•	Godrej & Boyce, Vikhroli	6.8 kms	20 mins*



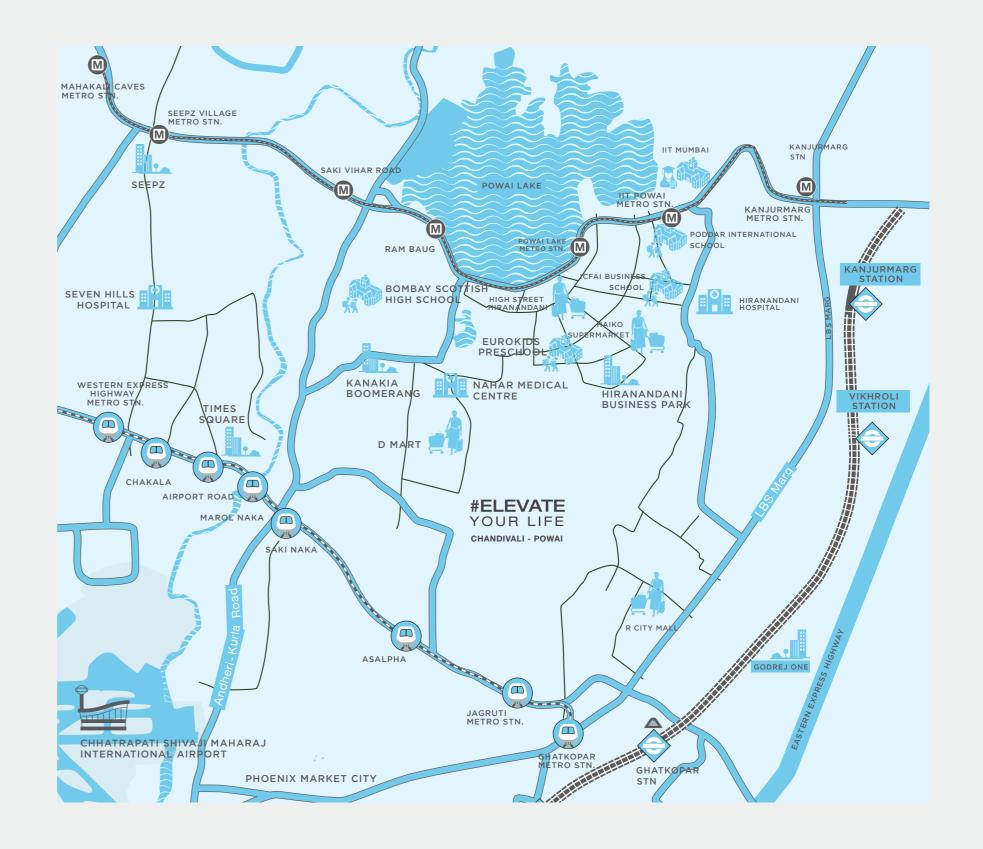
MALLS & SHOPPING CENTRE

•	DMart, Chandivali	0.9 kms	3 mins*
•	High Street Hiranandani, Powai	1.8 kms	6 mins*
•	Haiko Supermarket, Powai	2.5 kms	6 mins*
•	R City Mall, Ghatkopar	4.7 kms	14 mins*
•	Pheonix Market City, Kurla	6.1 kms	16 mins*



HOSPITALS

•	Nahar Medical Centre, Chandivali	1.1 kms	4 mins*
•	Hiranandani Hospital, Powai	3.3 kms	11 mins*
•	Seven Hills Hospital, Andheri East	5.2 kms	14 mins*



Source: Google Maps. Map not to scale.

https://mmrda.maharashtra.gov.in/documents/10180/9283015/Metro+Line+6+DPR/17c5ed14-e9fb-4920-9521-02eebb25c4a9The upcoming infrastructure facilities mentioned in the document are proposed to be developed by the Government and other authorities and we cannot predict the timing or the actual provisioning of these facilities, as the same is beyond our control. We shall not be responsible or liable for any delay or non-provisioning of the above. *The above time mentioned are drive times. Drive time refers to the approximate drive duration as provided above and the same is as per Google Maps recorded on 23rd December 2021 at 6 am.

AT THE HEART OF CONNECTIVITY



METRO LINE-1 STATIONS



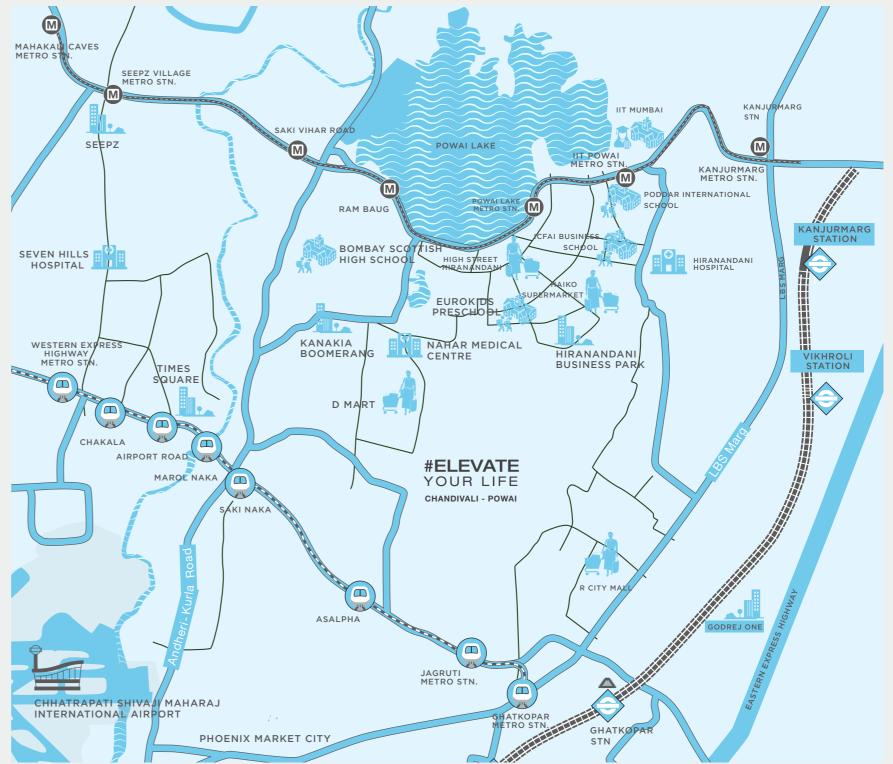


RAILWAY STATIONS



•	Powai Udyan Metro Station (Upcoming [^])	2.3 kms	7 min*
	Asalpha Metro Station	2.8 kms	
•	Saki Naka Junction Metro Station	3.2 kms	8 min*
•	L&T Powai junction	3.2 kms	9 min*
•	LBS-JVLR junction Kanjurmarg	5.1 kms	12 min*
•	Eastern Express Highway	5.1 kms	14 min*
•	International Airport	5.6 kms	14 min*
•	Vikhroli Railway Station	6.4 kms	15 min*
•	Western Express Highway (Bisleri Signal)	8.0 kms	16 min*

[^]https://mmrda.maharashtra.gov.in/documents/10180/9283015/Met-ro+Line+6+DPR/17c5ed14-e9fb-4920-9521-02eebb25c4a9The upcoming infrastructure facilities mentioned in the document are proposed to be developed by the Government and other authorities and we cannot predict the timing or the actual provisioning of these facilities, as the same is beyond our control.We shall not be responsible or liable for any delay or non-provisioning of the above. *The above time mentioned are drive times. Drive time refers to the approximate drive duration as provided above and the same is as per Google Maps recorded on 23rd December 2021 at 6 am.



Source: Google Maps. Map not to scale.

KEEPING YOU CLOSE TO ALL THE GOOD THINGS IN LIFE

Chandivali-Powai enjoys great rail connectivity. It is close to the Saki Naka Metro station (4 km) on the Versova-Andheri-Ghatkopar elevated metro corridor (Blue Line 1). Two under-construction metro corridors, Colaba-Bandra-SEEPZ Line (Aqua Line 3) and Lokhandwala-Jogeshwari-Vikhroli-Kanjurmarg Line (Pink Line 6), will connect the locality at MIDC and Powai Lake stations, respectively.

Well-connected to Western & Eastern Express Highway 8 minute[^] drive time to Saki Naka Metro Station and Asalpha Metro Station

Azad Nagar

D N Nagar

Chakala

WEH

Marol Naka

Saki Naka

Asalpha


Jagruti I
Nagar

Mumbai Metro Line 1

The upcoming Metro Line 6* will be ready by 2021-22: Lokhandwala-Jogeshwari -Vikhroli-Kanjurmarg Line Lokhandwala-Jogeshwari-Vikhroli-Kanjurmarg Line will boost public transport.

The 14.47-kms* Metro Line 6 Corridor will have 13 stations.

8 minute* drive time to Saki Naka In a status report by Mumbai Metropolitan Region Development Authority's (MMRDA), trial runs for Metro line 6 will be carried on from December 2021.



Source*: https://mmrda.maharashtra.gov.in/metro-line-1, https://mmrda.maharashtra.gov.in/documents/10180/9283015/Metro+Line+6+DPR/17c5ed14-e9fb-4920-9521-02eebb25c4a9
Disclaimer: The upcoming infrastructure facilities mentioned are proposed to be developed by the Government and other authorities and we cannot predict the timing or the actual provisioning of these facilities, as the same is beyond our control. We shall not be responsible or liable for any delay or non-provisioning of the above. The above time mentioned are drive times. Drive time^ refers to the approximate drive duration as provided above and the same is as per Google Maps recorded on 23rd December 2020 at 6 am.

A HOME THAT CONNECTS YOU TO ALL THAT'S GOOD

Drive your children to school at Bombay Scottish High School – 7minute drive time*



Enjoy a walk at Powai Lake Promenade -5 minute* drive time

Disclaimer: Drive time refers to the approximate drive duration as provided above and the same is as per Google Maps recorded on 23_{rd} December 2020 at 6 am.






Chandivali-Powai is nestled amidst the IT zone of Andheri East and the commercial zone of Powai. This tranquil location is also home to several IT multinational corporations, banks and educational institutions, making it an ideal location to live, work and play.

COMMERCIAL/OFFICE SPACE	LEAST ROAD DISTANCE (KM)	AVG. TIME* (MIN)
Hiranandani Business Park	2.7 Km	8 min
Supreme Business Park	2.6 Km	8 min
Kanakia Boomerang	1.7 Km	5 min
Times Square	2.7 Km	9 min
Kailash Corporate Lounge	4.0 Km	12 min
SEEPZ	4.8 Kms	12 min
ВКС	9.4 Km	24 min

*Drive time refers to the approximate drive duration as provided above and the same is as per Google Maps recorded on 23rd December 2020 at 6 am.

Stock image for representation purpose only.




ELEVATE YOUR LIFE AT GODREJ URBAN PARK

They say home is where the heart is. And the heart is where all the good things are at. So, we've created a place just for you. In the heart of the city. In the heart of good things. Love and laughter, happiness and peace, comforts and luxuries. It has everything your heart desires, served right by your side. With a the Rooftop Annexe, the Urban Resort Annexe and the Green Park Annexe – All the good things in life await you with open arms and an open heart.











STAR GAZING DECK



LIFE-SIZE CHESS



ENTERTAINMENT ZONE



HAMMOCK PARK



PARTY DECK



WORKPODS




READING NOOK



SENIOR CITIZENS SIT-OUT



YOGA AND MEDITATION ZONE





KID'S PLAY AREA



BASKETBALL COURT



SWIMMING POOL



KID'S POOL



POOL DECK



YOGA & MEDITATION AREA



WORK PODS



REFLEXOLOGY GARDEN




POOL-SNOOKER ROOM



SPA



GYMNASIUM





FRUIT ORCHARD



MIYAWAKI FOREST*



NATURE SIT OUT



HERB SPICE & FLOWER GARDEN



LEISURE LAWN




CLEAN AIR ZONE**

Stock images for representation purposes only

*The Developer endeavours to develop forest using Miyawaki technique on a portion of project land admeasuring approximately 400 square meters as per the sanctioned approvals.

**Clean Air Zone is a product of Evergreen Systems India Pvt. Ltd. and certified by CSIR- National Physical Laboratory which shall be installed in a portion in the landscape area of the Project. The Developer shall not be liable and/or responsible for the representations of whatsoever nature made with regard to the technology, efficiency, etc. of the Clean Air Zone product.









Outdoor Amenities

1 Main Entrance
2 Entrance Gate Area
3 Drop Off
4 Walking Trail

5 Fruit Orchard 6 Forest Area

7 Nature Sit Out 8 Senior Citizens Seating Area

9 Herb Spice & Flower Garden 10 Leisure Lawn

11 Event Plaza12 Kids Play Area13 Swing Park

14 Basket Ball Pole15 Rock Climbing Wall

16 Toddlers Play
17 Music Wall

21 Pool Deck

18 Feature Wall19 Swimming Pool20 Kids Pool

22 Open Shower & Changing Area 23 Lounge Seating

24 Stepping Stones25 Yoga & Meditation Area26 Work Station

27 Refloxology Garden

28 Feature Structures 29 Youngster's Sit Out 30 Clean Air Zone

Indoor Amenities (At Stilt level)

31 Recreation Hall

32 Recreation Zone for Kids

33 Indoor Games Room

34 Yoga Room

35 Pool-Snooker Room

36 Spa Room

37 Gymnasium



Artist's Impression. Not an actual site photograph.

No warranty is expressly or impliedly given that the completed development will comply in any degree with such artist's impression as depicted. The furniture, accessories, paintings, plantations, landscaping, items, electronic goods, additional fittings/fixtures, decorative items, false ceiling including finishing materials, specifications, shades, sizes and colour of the tiles, etc. shown in the image are only indicative in nature and are only for the purpose of illustrating/indicating a conceived layout and do not form part of the standard specifications/amenities/services to be provided in the unit and/or the Project.

